Fromm Wo. 10-300 (Vi210-10=7A)

PH0691623

UNITED STATES DEPARTMENT OF THE INTERIOR NATIONAL PARK SERVICE

NATIONAL REGISTER OF HISTORIC PLACES INVENTORY -- NOMINATION FORM

	DAV	A SE	T
FOR NFS USE	ONLY		
RECEIVED	join ()	1977	

DATE ENTERED

PEC 2 e 11977

SEE INSTRUCTIONS IN HOW TO COMPLETE NATIONAL REGISTER FORMS TYPE ALL ENTRIES -- COMPLETE APPLICABLE SECTIONS



AISTORIC

Denton County Courthouse AND/OR COMMON

2 LOCATION

STREET& NUMBER				
Public Square		-NOT FOR PUBLICATI	ON	
CITY, TOWN		CONGRESSIONAL D	STRICT	
Denton	VICINITY OF		24	
STATE	CODE	COUNTY	CODE	
Texas	048	Denton	121	

3 CLASSIFICATION

CATEGORY	OWNERSHIP	STATUS	PRESE	INTUSE
-DISTRICT	XpuBUC	YORCUPIED	AGRICULTURE	MUSEUM
ABUILDING(S)	-PRIVATE	-UNOCCUPIED	-COMMERCIAL	PARK
-STRUCTURE	-BOTH		-EDUCATIONAL	-PRIVATE RESIDENCE
-SITE	PUBLIC ACQUISITION	ACCESSIBLE	-ENTERTAINMENT	-RELIGIOUS
-OBJECT	INI PROCESS	-YES: RESTRICTED	AG.OVERINMENT	-SCIENTIFIC
	-BEING CONSIDERED	JEYES: UNRESTRICTED	-INDUSTRIAL	-TRANSPORTATION
			MILLITTAIRY	-OTHER:

DIOWNER OF PROPERTY

NAME			
	0.11		
County of Deents	011		
Public Square		4	
CITY, TOWN			STATE
Dentom	VICINITY OF		Texas
5 LOCATION OF L	EGAL DESCRIPTIO	N	
COLRIHOLSE, REBIRY OP THEREIC CE	fifie go o fende ecocontry (Cleherk, DeRebion	County Counthouse
STREET & NUMBER			
Public Square			
CITY, TOWN			STATE
Denton			Texas
6 REPRESENTATI	ON IN EXISTING SU	IRVEYS	
nnle Histor	ic Sites Inventory		
DATE			
1970		-FEDERAL iSEATE -	-COUNITY -LOCAL
DEPOSITORY FOR SURVEY RECORES TRESS	as Historical Comi	risi Dh	
CITY, TOWN			STATE
Austin	n.		Texas

7 DESCRIPTION

C	NDITION	CHECK ONE	CHECK O	NE
-EXCELLENT	DETERIORATED	-UNALITERED	X-ORIGINAL S	SITE
⊴GOOD —FAIR	RUINS	X-AAITERED	-MOVED	DATE-
	ONE OGLD			

DESCRIBE THE PRESENT AND ORIGINAL (IF KNOWN) PHYSICAL APPEARANCE

In the Denton County Courthouse inn Denton, architect W.C. Dodson, a prominant figure inn Central Texas architecture, modified the traditional crossaxial plan to allow the erection off a high central masonry tower. In the three estory structure, the charge central spaces including the courtroom were placed on either side off a single main corridor, allowing the supporting walls for the tower to pass through the center off the structure.

A corridor running east-west provides the main circulation space. On either endies a large stair prefabricated from cast iron components. As isstypical off Texas courthouses, offices off the county clerk, tax assessor, and tax collector are located on the ground floor while the large district courtroom and offices off the district clerk and judge's chambers are situated on the second floor. The third floor contains additional offices.

Handsome materials were used om the interior. A panneled wainscot adds to the richness off the corridors and stairways. This panneling along with the doors and door openings are finished with oil, highlighting the natural beauty off the wood.

Centered in the public square atop am eminence, the Denton County Courthouse is comprised off a group off imposing masses. Each facade consists off a five part composition with a projecting pavilion emphasizing the entrance. Each entrance pavilion is enriched by a Roman-arched opening, two ranges off columns and a triangular pediment. At each corner is a series off balconies surmounted by a tower with an ogival roof.

The dominant feature off the composition iss the central octagonal tower rising above a broad platform with four ancillary domes, a composition which was most certainly inspired by the dome off the French Cathedral, Florence Italy (1296). Two columns support the cornice over an observation platform in the tower base and a railing iss formed with masonry units.

Openings are spanned with stone lintels throughout, except att the entrances and the corner towers. The tower openings are spanned by Roman arches. Each entrance is emphasized by a Roman arch flamked by rectangular openings resulting inna composition off voids recalling the Palladian motif. Above the entrance columns bearing om pedestals support balconies with stone rails.

Masonry off harmonizing hues producess am impressive facade. The walls were tan quarry-faced sandstome innashlar pattern and the column capitals were carved inna basket weave motif innrædstone from the Ganzer quarry. The voussours, water table, string courses, and lintels are of cutt sandstome in nlight brown color. The column shaftssweere of pinkk Form No 110-300a ((Rev. 110-74))

> UNITED STATES DEPARTMENT OF THE INTERIOR NATIONAL PARK SERVICE

NATIONAL REGISTER OF HISTORIC PLACES INVENDORY -- NOMINATION FORM

FOR NPS US	E ONLY	
RECEIVED	JUN	6 1977
DATE ENTER	RED	DEC 201977

CONTINUATION SHEET Denton County ITEM NUMBER 7 PAGE 2

granite from Burnet. These columns, eighty im number, were fabricated im Fort Worth and were among the first to be finished with electric equipment. They were employed im the pedimented entry pavilions at each facade and imbalcony features at each corner.

Other decorative features contribute a subtle additional michness to the exterior. Stone carvings ornament the cornice which is surmounted by a balustrade, the posts of which are also enhanced by carved stone details. A bull's-eye window accents each pediment.

8 SIGNIFICANCE

PERIOD 	ARCHEOLOGY-PREHISTORIC ARCHEOLOGY-PREHISTORIC ARCHEOLOGY+HISTORIC AGRICULTURE JÄRCHTEOTURE JÄRCHTEOTURE - ART - COMMUNICATIONS	EAS OF SIGNIFICANCE CH 	HECK AND JUSTIFFY BELOW -LLANDSGARE ARCHITECTURE -LLAW -LLITERATURE -IMILITARY -IMILITARY -IMILITARY AMILITARY AMILITARY SPOLITICS/GOVERNMENT	RELIGION SCHENCE SCULPTWRE SOCIALYHUMANITARIAN THEATER TRANSPORITATION OTHER (SPECIFY)
SPECIFIC DAT	E§ 1895-1896	BUILDER/ARCH	HTHECT W.C. Bodson	9

STATEMENT OF SIGNIFICANCE

The Denton County Countingue possesses both architectural and historic significance. Im Romanesque style, one of Texas' most prominant nineteenth-century architects created a building with extraordinary richness incorporating a combination of forms that is similar in concept to many other courthouses but unique im composition. Since the founding of Denton, the public square on which this temple of justice is located, has been the focus of political activities im the county and the present courthouse has been the center of local government for three-quarters of a century.

Denton, county seat of Denton County, was established inn 1857 and named, as was the county, im honor of John B. Denton, whose memains are buried on the courthouse lawn. On a hundred acres of land domated by Hiram Cisco, William Loving and William Woodruff, the fourth county seat of Denton County was established and lots were sold at public auction on January 10, 1857. The first courthouse was a frame building on the north side of the square. Itt burned im 1875 and was replaced by a brick structure designed and built by J.H. Britton in 1876-18977. The building was located im the center of the town square.

After twenty years off service this structure ceased too be satisfactory and public pressure mounted for the construction off a new courthQuse. On February 16, 1895, the Fort Worth Daily Gazette reported that, "severall parties secreted on the upper stairway supplies off barrels, coal scuttles, bricks and the like, and att a given signal turned them all loose down the stairs creating a fearful state off mind off those familiar with the conditions off things."

On July 3, 1895, the Commissioners' Court authorized the comstruction off a new building specifying "the Romanesque style of Architecture for the Denton County Courthouse as shown inn the design prepared by Architect J.R. Gordon." Subsequent study off Gordon's plans resulted innhis discharge for some reason not recorded. The commission was then awarded to architect W.C. Dodson who was ordered to prepare plans, specification and details, as well as to supervise construction by contractor Tom Lovell. Dodson was to receive a 5% commission based on the cost off the building which was \$1000,000.00.

Completed inn 18996, the courthouse continues to serve its original function.

9 WAJOR BIBLIOGRAPHICAL REFERENCES

Robinson, Willard B., Todd Webb, Texas Public Buildings off thre Nineteenth Century, Autin, 1974.

Fort Worth Daily Gazette, February 166, 1895, p. 5; February 12, 1896, pp88. Denton County Commissioners' Court Minutes, Vols. A and C.

10 GEOGRAPHICAL DATA

ACREAGE OF NOMINATED PROPERTY 2 30258

A 1,4 6774 0,3P 13.617,614,8,5 1 ZONE EASTING NORTHING C 1 1 1 1 1 1 1 1 1 1 1 1 1 1	BL HHH HI
VERBAL BOUNDARY DESCRIPTION	

The courthouse is located on the public square at the intersection of farm too market highways, 21664 and 4426.

		. t		and the R
LIST ALL STATE	S AND COUNTIES FOR PRO	PERTIES OVERLAPPIN	TATE OR COUNTY BOUN	IDARIES
STATE	CODE	COUNTRY		CODE
STATE	CODE	COUNTY		CODE
NAMETITE Willar	RED BY A B: Robinson, H	Fofessor of Ar	chitecture	
	ser-Research Ass		12-15-76	
	itecture-Texas 1	ech University	806=742=2 TELEPHONE	464
P.O. Box 4499			STATE	
Lubbock	-		Texas	
	RIC PRESERVAT EVALUATED SIGNIFICANC			An element of the
hereby nominate this prope	storic Preservation Officer for entry for inclusion in the Natio forth by the National Park Se mon Officer signature	mall Register and certify th		
THE pagas Stat	e Historic Prese	ervation Officer	DATE	
orinp's use only I hereby certify tha	T THIS PROPERTY IS MICLL	DED IN THE NATIONAL R	DATE /12	120/22-
ATTREST: Chin	Ladin-	Confermation-	REENER OF THE MT	C .77
YNTE ATTIC HAN	IUL WISIGTER			

Property		77001938
Denton County Courthois		Dentow
Texas Forking T	6.6.77.911	
TECHNICAL Photos: 3 Maps		CONTROL OK 2.7.77
		HISTORIAN
	ARCHITE	CTURAL HISTORIAN
		ARCHEOLOGIST
4		Bracham 11/2 3/77
		HAER Inventory Review
	F	REVIEW UNIT CHIEF Goeept Lebouch 12/15/77
		BRANCH CHIEF
		KEEPER WM 12/20/77
National Register Write-up Federal Register Entry	Send-back Ro-submit	Entered DEC 20 19377

United States Department of the Interior National Park Service WASSD NDD.77




PROPERTY OF THE RATIONAL REGISTER

7	Denton County (Denton, Texas	Courthouse	
•	Texas Historica THC	al Commission,	8-3-70
	West elevation		
	Photo #1 η_3		
		JUN 6 1977	DEC 2 0 1977
4			

Completed in 1896, the Denton County Courthouse in Denton, Texas, was designed in Romanesque Style. Located on the public square, this "temple of justice" has been the focus of political activities in the county since its construction. It was listed in the National Register of Historic Places in 1977. (Texas Historical Commission)

AND DE THE MARCHAE HE

Return to Toni Lee, National Park Service, 343-9520



Denton County Courthouse Denton, Texas


Texas Historical Commission, 8-3-70 THC

South elevation

Photo #273

JUN 6 1977

DEC 2 0 1977





Denton County Courthouse Denton, Texas

Texas Historical Commission, 8-3-70 THC

Southwest oblique

S BADYA MARK B . W- - --- - -----

Photo #3 73

EV.A.

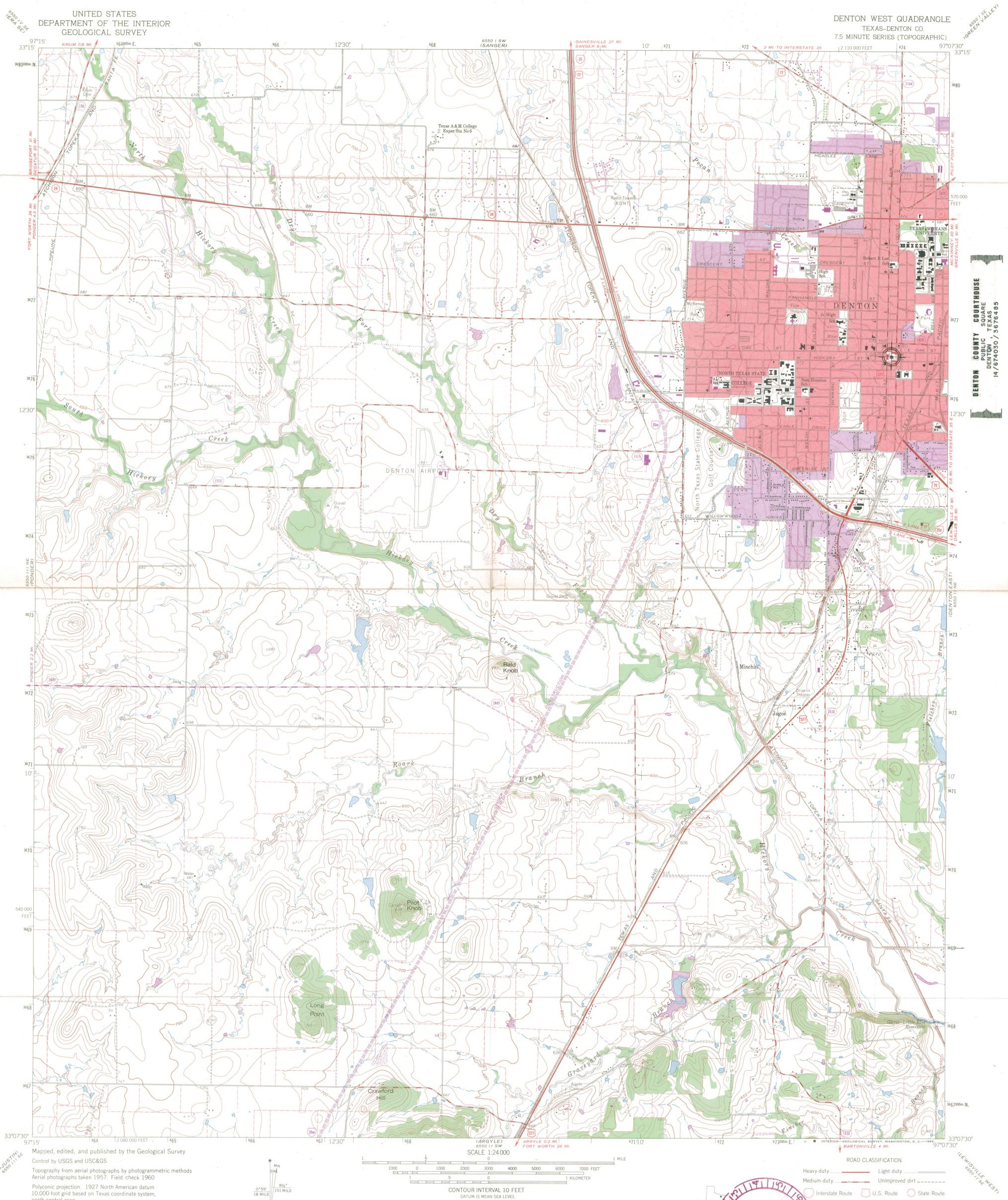
1111-1111

JUN 6 1977

026 60 1973

14 INOL

N.A.



0°59′ || / 8½° 18 MILS || / 151 MILS Polyconic projection. 1927 North American datum 10,000-foot grid based on Texas coordinate system, north central zone 1000 meter Universal Transverse Mercator grid ticks, zone 14, shown in blue UTM GRID AND 1968 MAGNETIC NORTH DECLINATION AT CENTER OF SHEET Fine red dashed lines indicate selected fence and field lines where generally visible on aerial photographs This information is unchecked Red tint indicates area in which only landmark buildings are shown Revisions shown in purple compiled by the Geological Survey from aerial photographs taken 1968. This information not field checked Area covered by dashed light-blue pattern is APR177969 inundation to 532 feet Purple tint indicates extension of urban areas

THIS MAP COMPLIES WITH NATIONAL MAP ACCURACY STANDARDS FOR SALE BY U.S. GEOLOGICAL SURVEY, DENVER, COLORADO 80225, OR WASHINGTON, D.C. 20242 A FOLDER DESCRIBING TOPOGRAPHIC MAPS AND SYMBOLS IS AVAILABLE ON REQUEST

CONTOUR INTERVAL 10 FEET

DATUM IS MEAN SEA LEVEL

Interstate Route 💭 U.S. Route 🚫 State Route

DENTON WEST, TEX.

N3307.5-W9707.5/7.5

1960 335 55 TO EVISED 12B V812 335 55 TI XW_SERIES V812 3

QUADRANGE LOCATION JUN 6 1977 NATIONAL REGISTE

(6)

OFC 20 BIT

ENTRIES IN THE NATIOMAL REGISTER

STATE TELAS

Date Enteredi DFC 2 Q 1977

Name

Hihm County Courtliousa and Jafil

Bluff Dalo Suapanalou Dridga

Nteatoa Coxtaty Contributise

Presidio Charty (JourthouKes

Location

Cameron Milain Coaiity

Bluff jGåls Erath Comicy

Destina Deaton County

Xksn&cm County Presidio County

Presidio Cotsnty

Mott/js

880

Also Notified

Hon. Lloyd M. Bentsen

Hoa, Jobn G. Towar Eon. W. R. Ross Hon. Oisar f&utlesoa lioa. Ilay Roberta lioa. Richard C. Máite

Regioaal Director» Southwest Rogioa

State Historic Procarwaticm Officer Mr. Trutitt Latisfar Esecutive Director Te3ne Ut*sCotical CommiMion P.O. Bos 12276, Cepittol Station Austin, Xexas 76711

NATIONA	I REGI	STER	DATA	SHEET
(INAME as it appears on federal register	er (2) 01	THER NAMES	DARKA .	3) date of entry:
(5) LOCATION street & number	city / town	vicinity of	state	00111 (6)NPS RECION
Public Square	Denton		TX Denton	SW
OWNER OPRIVATE DISTATE OMUNICIPAL ROBBET ON				ADM(NISTRATOR:
@ EXISTING SURVEYS DHALL DHALL DHALL ON HE OFUND	DIE DIE DIE CONCRESS DISTR	24th BSOURCE	NOMINATION	TATI Difiniai
Buring Bartonal BEGIETTE HISTORIC OLSTALEY!	IN I YES AND	REMARCY .	LING ACK AM	DUDEAL OPPIRATE DEGAMINTION
Igood Qunexposed Green	red Coriginal site Itered Cmoved Instructed Conknown synted			
BACCESS Data-Responded Data-Geogeneter	est 🖸 Res descents 🗇 Landressen 🗐	userne ar Des De 😡	11110 12112 18	PROPERTY & RIVTORIC DISTRICT TE PHE HIM
	ACTALIBIAN	13 COMMENTER 6091, 11 COMMENTER 6091, 11 COMMENTER 11 COMMENTER 11 COMMENTER 11	TALITICKINI-15	"oldest"
	NAULTRY-13 D MUTIC - 18 NYLWINSK-14 D PHILKOPPER-TH	TRANSPORT FILENESS		'anly' (2
WHEN BETTERING AND ADDARDED AND THE CONTENTS	68	dates st 0000 contration many distailant; sufface pressi;		AUSDCIATION
Garchittentural style(s)	Carchiteet	6	master builder:	Gungineer
() Iandasape arshitzet / garden designer	minterior decorator:	@ artist	Gartiann:	mhullder/contractor:
MAMES give rule & date				
TANKE.				
INSTITUTIONAL =				
SONATIONAL REGISTER WRITE-UP				

dala dala